RC BEIRUT COSMOPOLITAN PRESENTATION LEBANON AND BEIRUT PORT EXPLOSION

Habib Saba habibsaba@gmail.com 2020-09-09

Content

- Location
- □ Antiquity
- Ottomans to World War I
- □ Lebanon and Provinces
- Geography
- □ Multi-Sectarian State
- □ Religion and Politics
- □ Lebanon Political Context
- ☐ Beirut and Explosion
- □ Explosion Statistics
- □ Recovery General Needs
- □ RC Beirut Cosmopolitan Priorities
- □ RC Beirut Cosmopolitan RY Focus
- ☐ Beirut Explosion Report Video, Before and After Video, Map





Locating Beirut – Approx 16,358km from Wellington direction North West



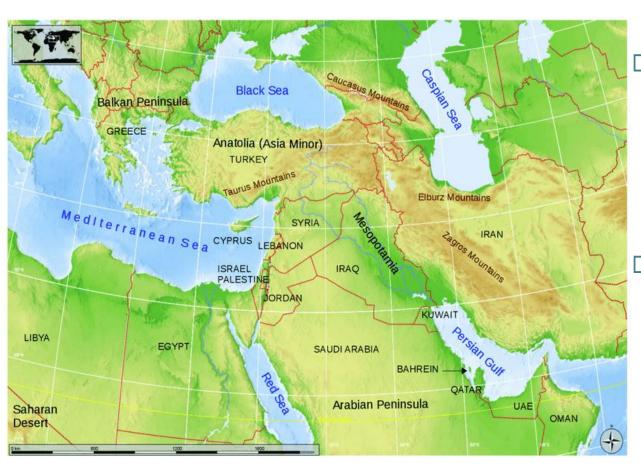








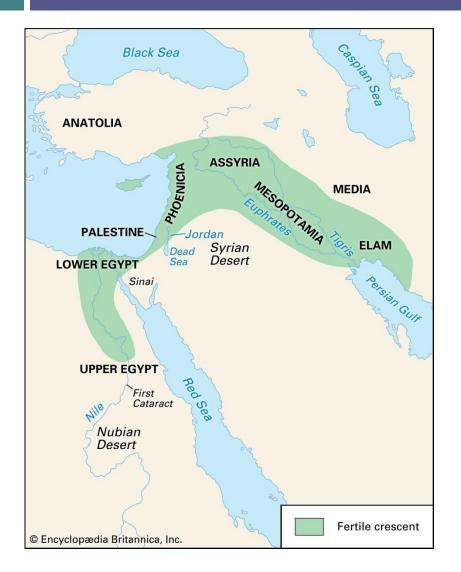
Lebanon, Neighbourhood & Conflict



- Syrian
 Conflict to
 East and
 North
- Palestine/IsraelStruggle toSouth



History - Fertile Crescent



- □ Cradle of Western Civilization
 - First Settlement of agricultural communities starting as early as 9000BC
 - Mesopotamia
 - Phoenicia/Canaan
 - Egypt







□ A Trading Civilization

■ Roughly 1000 BC to 200 BC

Spanned the Mediterranean and Beyond

Major Phoenician cities

- Byblos
- □ Sidon
- **■** Tyre

Phoenician Alphabet

Origin of All Phonetic Alphabets





Ottoman Rule, Mount Lebanon and the State of Beirut





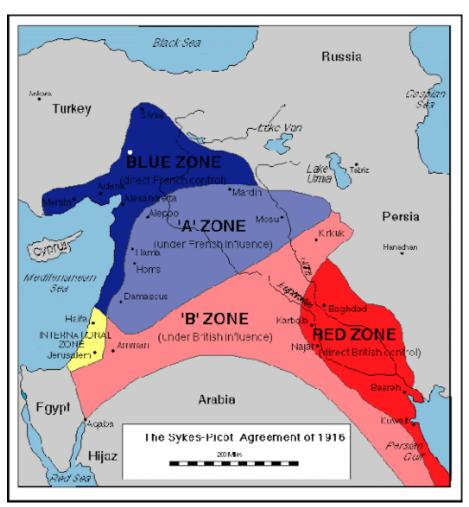
□ Ottoman Rule

- Mid 1500s till end of World War I
- The Administrative State of Beirut Extended practically along the entire East Mediterranean Coast
- Mutasarifiyat Mount Lebanon was autonomous with close links to West especially France
- Mount Lebanon historically provided a sanctuary for the persecuted





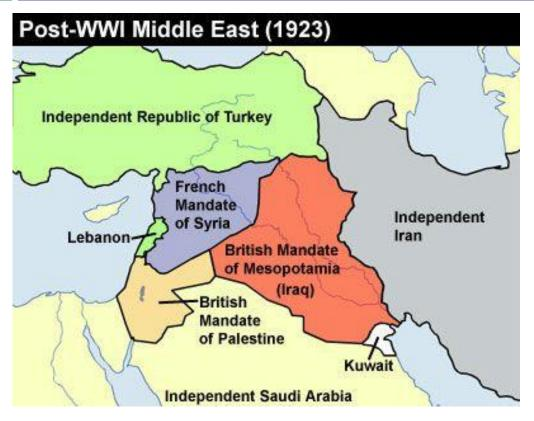
1916 Sykes-Picot Agreement



- Prior to end of
 World War I colonial
 Powers (France and
 Great Britain)
 carved out what
 would be the spoils
 of victory
 - Lebanon (and Syria) would ultimately come under French Control
- □ Balfour Declaration 1917







- The State of
 Greater Lebanon
 created under
 French Mandate
 - **■** 1 September 1920
 - Greater Lebanon

 "celebrates" its

 100 year anniversary

 on 1 September 2020



Lebanon Independence and Governorates (or Provinces)

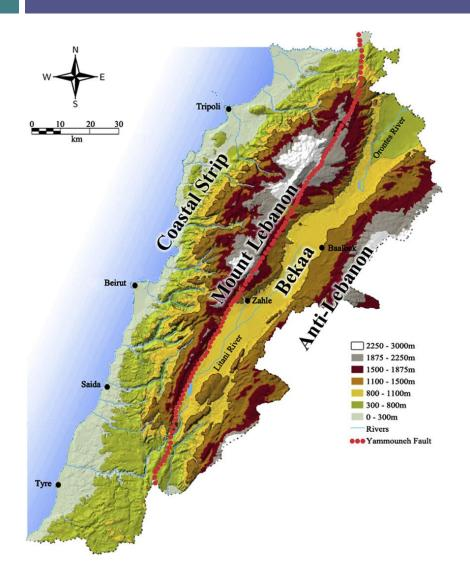


- □ Lebanon Gains Independence From France in 1943
 - Independence day 22 Nov
- □ Governorates
 - Beirut
 - Mount Lebanon
 - North Lebanon
 - South Lebanon
 - Bekaa
 - Major Port Cities
 - Beirut
 - Tripoli
 - Byblos
 - Sidon
 - Tyre





Lebanon Geography

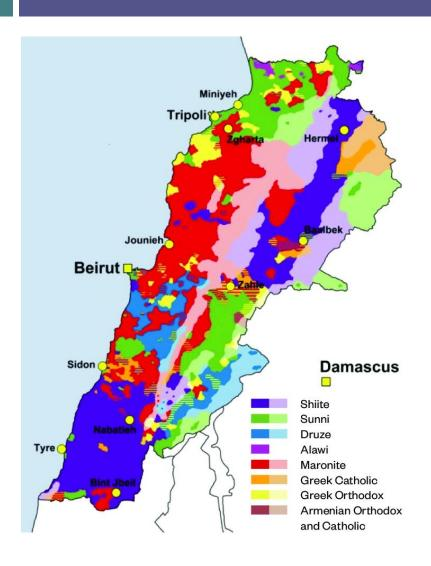




- □ No deserts
- □ No camels
- ☐ Yes Snow & Ski
- □ Peak: 3,088metres (The Black Corner)



Lebanon Religious Community



- □ 18 Different religious sects in Lebanon
 - **■** Maronite Christian
 - Sunni Islam
 - □ Shiite Islam
 - □ Plus 15 other sects



Lebanon Religion and Politics

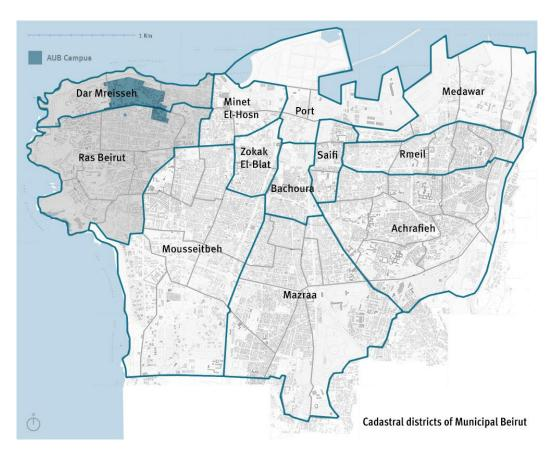


- Confessional Political System
 - □ President Christian Maronite
 - Prime Minister Sunni
 - Head of Parliament Shiite
 - 128 seat Parliament divided equally between Christians and Muslims
 - Government quotas are allocated equally between Christians and Muslims





Beirut Port and Districts



- □ Beirut − Home of First Law School (Roman Era)
- □ Capital of Lebanon
- CentralizedGovernment

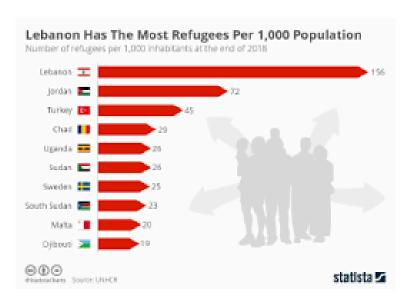




Situation Leading up to Beirut Explosion

- □ 30 Year Political Dysfunction (1990-2020)
 - □ (Prior to that 15 year civil war (1975-1990)
 - Political bickering, clientelism, corruption
 - Geo-political entanglement
 - Two regional political axes Saudi(Sunni) and Iran(Shiite)
 - Lebanon is a microcosm of the region politically/religiously
 - Dividing politics and allegiances in Lebanon
 - Still no regular electricity, basic services
 - Severe deterioration of basic services in recent years
- □ Revolution ("Thawra") starting 17 October 2019
- □ Economic and Financial Meltdown
- □ Capital Control Banking Sector
- □ And then COVID-19 from March 2020

In addition Syrian and Palestinian Refugees



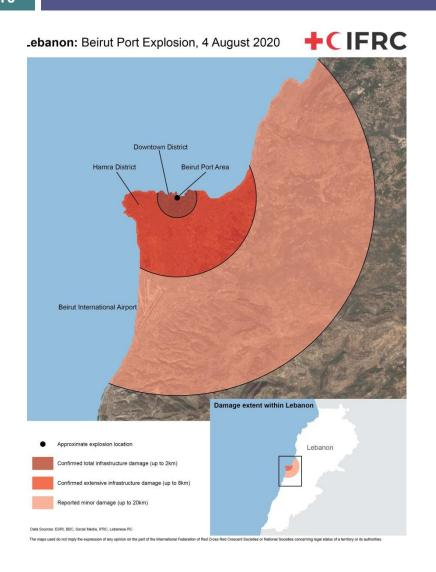
- Roughly 2millionSyrian
- □ Roughly 500,000

 Palestinian Refugees
- Putting additional pressure on a broken system

Beirut Explosion – 4 August 2020




Beirut Port Explosion - 4 August 2020



- □ 1. point of impact
- 2. confirmed total infrastructure damage (up to 2km)
- □ 3. confirmed extensive infrastructure damage (up to 8km)
- □ 4. Reported minor damage (up to 20km)














Beirut Explosion Statistics



- 2,750 tonnes of ammonium nitrate (equivalent to 1.0 to 1.5 kt of TNT)
- One of the most powerful non-nuclear blasts in history
 - 171 killed
 - 100s reported missing
 - **□** 6,000 wounded
 - 300,000 displaced
 - 70,000 inhabitable units damaged
 - \$15+ Billion USD damage







Beirut Recovery - Needs

- □ Immediate Relief and Cleanup
 - Medical Supplies, PPE Equipment
 - **□** Food
 - □ Shelter, Blankets and House items
 - Cleaning Up Damage and Debris
- □ Long Term Effort
 - Repairs and Reconstruction
 - Psychological and Trauma Support
 - Collecting Recyclable Material (Glass, Aluminium, Metal, Wood, etc)



Beirut Recovery - RC Beirut Cosmopolitan Focus

- □ Repairs and Reconstruction Needy Areas
 - Hospital Karantina
 - Paediatric and Neonatal Operating Theater 400k USD
 - Paediatric wing 90k USD
 - Joining Forces with RC Metn for Minor Home Repairs in Area Surrounding Explosion
- □ Psychological and Trauma Support
 - Collaborate with NGO's
- Collecting Recyclable Material
 - □ Glass, Aluminium, Metal, Wood, etc
- □ Rotaractors/Interactors on the ground with NGOs

RC Beirut Cosmopolitan – RY 2020/2021 Focus

- □ Vision: Enhanced Quality of Life for All in our Community
- □ RY Theme: Sustainable Living
- Project Focus: Sustainable Community
 Economic Development with Positive
 Environmental Impact Where Possible
- □ Addressing the needy especially those falling below Poverty Line

Videos and Maps

- □ Port of Beirut explosion report video
 - https://youtu.be/FnSr820S2Mk
- Before and After Video
 - https://www.youtube.com/watch?v=igOoeOPhDWY
- Map Proximity Karantina Hospital to Explosion point
 - https://www.google.com/maps/place/Beirut+Governmental+Hospital+-+Karantina/@33.9023082,35.5206393,15z/data=!4m5!3m4!1s0x151f1667849e7d69:0xb1a8f15330bcdf6a!8m2!3d33.9023082!4d35.529394?hl=en

Thank You!